

Government of India Ministry of Earth Sciences India Meteorological Department



Press Release Date: 05thApril, 2025 Time of Issue: 1400 hours IST

Subject: i. Heatwave to severe heat wave likely over Gujarat and Rajasthan during 05th-09th and heat wave over Madhya Pradesh during 07th-09th April and over South Punjab, Haryana and adjoining west Uttar Pradesh on 07th & 08th April.

ii. A fresh spell of rainfall along with thunderstorm & lightning is likely over East India

ii. A fresh spell of rainfall along with thunderstorm & lightning is likely over East India during 07th-09th April.

i.Realised weather during past 24 hours till 0830 hours IST of today, the 05th April 2025 (Annexure I):

- Thunderstorm accompanied with Squally/Gusty winds prevailed at isolated locations over Chhattisgarh, Rayalaseema, Madhya Maharashtra, North Interior Karnataka, Tamilnadu and Kerala.
- ❖ Heavy to very heavy rainfall occurred at isolated places over Tamil Nadu; heavy rainfall at isolated places over South Interior Karnataka, Kerala and Arunachal Pradesh.
- ❖ Heatwave to severe heatwave conditions prevailed at isolated pockets over Saurashtra & Kutch.
 For more details of realised weather, kindly refer Annexure I

Temperature:

❖ Temperature observations during past 24 hours till 0830 hours IST of today are provided in Annexure II.

ii. Weather Systems, Forecast and Warnings (Annexure III & IV):

- An upper air Cyclonic Circulation lay over northeast Assam & neighbourhood in the lower tropospheric level.
- A cyclonic circulation lies over southeast Bay of Bengal & neighbourhood in lower tropospheric level
- ❖ A north-south trough runs from north Madhya Maharashtra to north Tamil Nadu across Interior Karnataka in lower tropospheric level.
- Under the influence of these systems and confluence of moist winds from Arabian sea and Bay of Bengal in lower tropospheric levels;
 - ✓ **Isolated to Scattered** light/moderate rainfall accompanied with **thunderstorm, lightning & gusty winds (speed 40-50 kmph)** likely over Kerala & Mahe, Karnatak, Andhra Pradesh, Tamil Nadu on 05th & 06th; Andaman & Nicobar Islands on 05th & 06th; Northeast India during 05th- 09th and Bihar, Odisha, West Bengal and Jharkhand during 07th-09th April.
 - ✓ **Isolated Hailstorm** likely over Assam & Meghalaya on 05th & 06th April and Bihar on 8th April.
 - ✓ **Heavy rainfall** very likely at isolated places over Kerala & Mahe, Tamil Nadu on 05th & 06th; South Interior Karnataka on 05th; Assam & Meghalaya and Andaman & Nicobar Islands on 06th April.
- **❖** A fresh Western Disturbance is likely to affect Western Himalayan region from 08th April, 2025.
 - ✓ **Scattered to fairly widespread** light/moderate rainfall accompanied with **thunderstorm**, **lightning & gusty winds (speed 30-40 kmph)** likely over Jammu-Kashmir-Ladakh-Gilgit-

- Baltistan-Muzaffarabad and isolated to scattered rainfall over Himachal Pradesh and Uttarakhand during 08th-11th April.
- ✓ **Isolated Hailstorm** likely over Jammu-Kashmir-Ladakh-Gilgit-Baltistan-Muzaffarabad on 09th April.

Temperature Forecast:

- ❖ Gradual rise in maximum temperatures by 3-5°C likely over many parts of Northwest India during 05th-08th and fall by 2-3°C during 09th-10th April.
- ❖ Gradual rise in maximum temperatures by 3-5°C likely over many parts of central India during 05th-07th and no significant change during 08th-11th April.
- ❖ Gradual rise in maximum temperatures by 3-4°C likely over Maharashtra & south peninsular India during 05th-11th April.
- ❖ Rise in maximum temperatures by about 2°C likely over Gujarat during 05th-06th and no significant change during 07th-11th April.
- ❖ Gradual rise in maximum temperatures by 2-3°C likely over many parts of east India (except Bihar) during 05th-07th and no significant change during 08th-11th April.
- ❖ No significant change in maximum temperatures likely over rest parts of the country during 05th-11th April.

Heat wave and Hot & Humid weather warning:

- **❖** Heat Wave to severe heat wave conditions very likely to continue to prevail at isolated to few pockets of Saurashtra & Kutch during 05th-09th; over West Rajasthan during 06th-09th and East Rajasthan on 07th April.
- ❖ Heat wave conditions very likely in isolated pockets of Rajasthan during 05th-10th; West Uttar Pradesh, south Haryana, Delhi, Punjab on 07th-08th; Himachal Pradesh during 05th-07th; Gujarat Region during 06th-09th; West Madhya Pradesh during 07th-10th, East Madhya Pradesh on 08th & 09th and Vidarbha on 09th & 10thApril.
- ❖ Hot & humid weather is likely over Gujarat state during 05th-10th and over Konkan & Goa during 05th-09th April, 2025.
- iv. Weather conditions and forecast over Delhi/NCR during 05th April to 08th April, 2025 (Annexure V)

For more details, kindly refer National Weather Bulletin:

https://mausam.imd.gov.in/responsive/all india forcast bulletin.php

For District wise warnings refer:

https://mausam.imd.gov.in/responsive/districtWiseWarningGIS.php

Significant weather reported during past 24 hours till 0830 hours IST of today:

- ❖ Light/moderate Rainfall observed at most places over; at many places over Andaman & Nicobar Islands; at few places over Tamilnadu Puducherry & Karaikal; at isolated places over East Uttar Pradesh, Arunachal Pradesh, Assam & Meghalaya, Nagaland, Manipur, Mizoram & Tripura, Konkan & Goa, Madhya Maharashtra, Kerala & Mahe, Coastal Andhra Pradesh & Yanam, Telangana, Rayalaseema, Interior Karnataka, East Madhya Pradesh, Jharkhand and Odisha.
- ❖ Thunderstorm with lightning reported at isolated places over Konkan & Goa, Madhya Maharashtra, Tamilnadu Puducherry & Karaikal, Kerala & Mahe, Interior Karnataka.

Rainfall recorded (in cm):

- Tamil Nadu: Kozhiporvilai (dist Kanyakumari) 19,Gobichettipalayam (dist Erode), Tiruppur PWD (dist Tiruppur) 15 each, DC Office Tiruppur (dist Tiruppur), Adayamadai (dist Kanyakumari), Pechiparai (distKanyakumari) 13 each, Uthukuli (dist Tiruppur) 12, Tiruppur North (dist Tiruppur) 11, Colachel (dist Kanyakumari), Elanthakuttai Medu (dist Erode), Tiruppur South (dist Tiruppur)10 each, Kavundapadi (dist Erode), Kil Kotagiri Estate (dist The Nilgiris), Sothuparai (dist Theni) 9 each, Nambiyur (dist Erode), Coimbatore AP (dist Coimbatore), Sulur (dist Coimbatore) 8 each, Annur (dist Coimbatore), Avinasi (dist Tiruppur), Eraniel (dist Kanyakumari), TNAU Coimbatore(dist Coimbatore). Oothu (dist Tirunelveli), Natham **AWS** (dist Dindigul), Rameswaram Ramanadhi Dam Section (dist Tenkasi), Coimbatore_AMFU AWS (distRamanathapuram), (distCoimbatore) 7 each
- ★ Kerala & Mahe: Konni Arg (dist Pathanamthitta) 7, Vadakara (dist Kozhikode) 6, Alathur (distPalakkad) 6, Malampuzha Dam Aws (dist Palakkad) 6,
- ❖ South Interior Karnataka: Begur (dist Chamarajanagar) 9, Krishnarajasagara (dist Mandya) 8, Gundlupet (dist Chamarajanagar) 7,
- ❖ Arunachal Pradesh: Tuting (dist Upper Siang) 7, Tuting_ Aws (dist Upper Siang) 4

Squally winds/ Gusty winds reported (in knots, hrs IST):

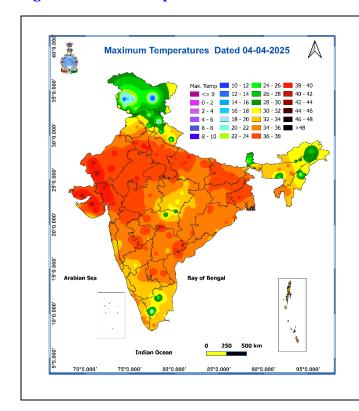
- **❖ North Interior Karnataka**: Gadag(20,2030)
- ❖ Madhya Maharashtra: Karjat(25,1700), Ins Shivaji_Lonavala(26,1615), Talegaon(26, 1700), Lavasa(21,1630), Dapodi(21,1745)
- * Rayalaseema: Cs_Puram(20,1730),
- Chhattisgarh: Koriya(20kts,1445), Kanker(20kts, 1015)
- **❖ Tamil Nadu**: Kovilpatti_Amfu(22, 1500)
- Kerala: Karapuzha(28,1830),

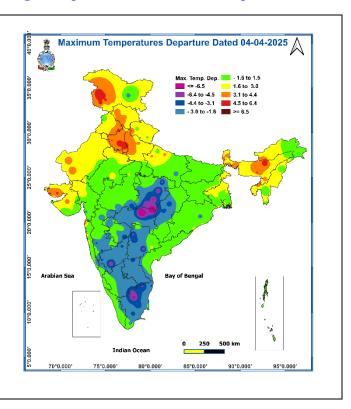
Temperature observations during past 24 hours till 0830 hours IST of today:

- Yesterday, Maximum Temperatures showed rising tendency during past 24 hours by 2-4°C over Jammu, Vidarbha, East Madhya Pradesh, south Madhya Maharashtra, Telangana, Chhattisgarh; falling tendency by 2-4°C at many places over Gangetic West Bengal, Tamilnadu Puducherry & Karaikal, Kerala & Mahe and no significant change over the rest parts of the country.
- ❖ Yesterday's Maximum Temperatures were in the range of 40-44°C over some parts of Saurashtra & Kutch, at isolated places over southwest Rajasthan, north Gujarat Region; 36-39°C in many parts of Haryana, Chandigarh & Delhi, Uttar Pradesh, Bihar, Gangetic West Bengal, Madhya Pradesh, Chhattisgarh, east Rajasthan, Tamilnadu Puducherry & Karaikal, Kerala & Mahe, Maharashtra; 32-35 °C over Punjab, west Assam, Odisha, Coastal Andhra Pradesh & Yanam, Karnataka and 20-25 °C over Western Himalayan Region. Yesterday, the highest maximum temperature of 44.5°C was reported at Bhuj (Saurashtra & Kutch) over the country. (Fig.1)
- Yesterday, Maximum Temperatures were above normal by 4-6°C over some parts of Saurashtra & Kutch, Odisha; by 2-4°C over Punjab, south Haryana, Delhi, Rajasthan, Gujarat region, Uttar Pradesh, West Madhya Pradesh, Bihar, Sub-Himalayan West Bengal & Sikkim, Assam & Meghalaya, Nagaland, Manipur, Mizoram & Tripura; below normal by 2-4°C over Vidarbha, Telangana, Maharashtra, Rayalaseema, Karnataka, Tamilnadu Puducherry & Karaikal and near normal of rest parts of the country. (Fig. 2).

Fig. 1: Maximum Temperatures



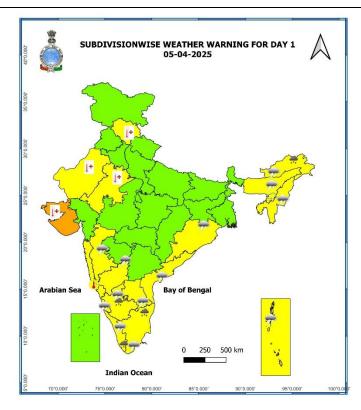


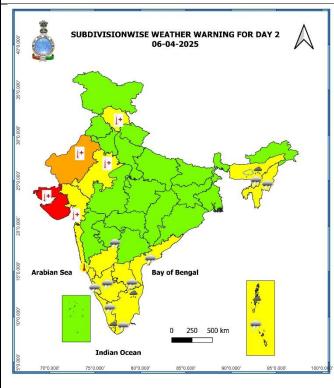


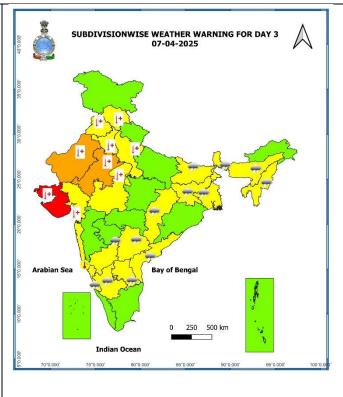
ANNEXURE III

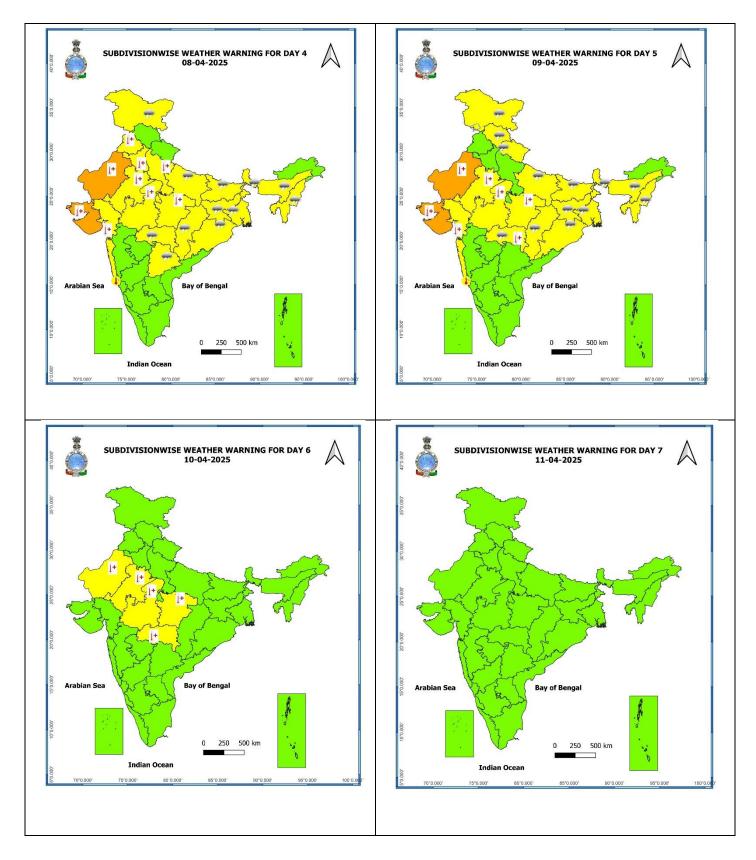
7 Days Rainfall Forecast										
S. No.	Subdivision	03-Apr	04-Apr	05-Apr	06-Apr	07-Apr	08-Apr	09-Apr		
		Day 1	Day 2	Day 3	Day 4	Day 5	Day 6	Day 7		
1	ANDAMAN & NICOBAR ISLANDS	WS	WS	WS	FWS	FWS	SCT	SCT		
2	ARUNACHAL PRADESH	SCT	ISOL	ISOL	ISOL	ISOL	ISOL	SCT		
3	ASSAM & MEGHALAYA	ISOL	SCT	FWS	SCT	SCT	FWS	WS		
4	NAGALAND, MANIPUR, MIZORAM & TRIPURA	ISOL	SCT	FWS	SCT	SCT	ISOL	SCT		
5	SUB-HIMALAYAN WEST BENGAL & SIKKIM	ISOL	ISOL	ISOL	SCT	SCT	FWS	FWS		
6	GANGETIC WEST BENGAL	ISOL	DRY	DRY	SCT	ISOL	ISOL	SCT		
7	ODISHA	ISOL	ISOL	DRY	ISOL	ISOL	ISOL	ISOL		
8	JHARKHAND	ISOL	DRY	DRY	ISOL	ISOL	ISOL	SCT		
9	BIHAR	DRY	DRY	DRY	ISOL	ISOL	ISOL	ISOL		
10	EAST UTTAR PRADESH	ISOL	DRY	DRY	DRY	ISOL	ISOL	ISOL		
11	WEST UTTAR PRADESH	DRY	DRY	DRY	DRY	DRY	ISOL	ISOL		
12	UTTARAKHAND	DRY	DRY	DRY	DRY	ISOL	ISOL	SCT		
13	HARYANA CHANDIGARH & DELHI	DRY	DRY	DRY	DRY	DRY	ISOL	ISOL		
14	PUNJAB	DRY	DRY	DRY	DRY	DRY	ISOL	ISOL		
15	HIMACHAL PRADESH	DRY	DRY	DRY	DRY	ISOL	SCT	ISOL		
16	JAMMU & KASHMIR AND LADAKH	DRY	DRY	DRY	DRY	SCT	FWS	SCT		
17	WEST RAJASTHAN	DRY								
18	EAST RAJASTHAN	DRY								
19	WEST MADHYA PRADESH	ISOL	DRY	DRY	DRY	DRY	DRY	DRY		
20	EAST MADHYA PRADESH	ISOL	DRY	DRY	DRY	DRY	DRY	DRY		
21	GUJARAT REGION	DRY								
22	SAURASHTRA & KUTCH	DRY								
23	KONKAN & GOA	ISOL	ISOL	ISOL	DRY	ISOL	ISOL	ISOL		
24	MADHYA MAHARASHTRA	ISOL								
25	MARATHAWADA	ISOL								
26	VIDARBHA	ISOL	DRY	DRY	DRY	ISOL	ISOL	ISOL		
27	CHHATTISGARH	DRY	DRY	DRY	ISOL	ISOL	ISOL	ISOL		
28	COASTAL ANDHRA PRADESH & YANAM	SCT	SCT	ISOL	ISOL	ISOL	ISOL	ISOL		
29	TELANGANA	ISOL	DRY	DRY	ISOL	ISOL	ISOL	ISOL		
30	RAYALASEEMA	FWS	SCT	ISOL	ISOL	ISOL	ISOL	ISOL		
31	TAMILNADU PUDUCHERRY & KARAIKAL	SCT	SCT	ISOL	ISOL	ISOL	ISOL	ISOL		
32	COASTAL KARNATAKA	FWS	SCT	SCT	ISOL	ISOL	SCT	SCT		
33	NORTH INTERIOR KARNATAKA	ISOL	ISOL	ISOL	ISOL	ISOL	SCT	ISOL		
34	SOUTH INTERIOR KARNATAKA	FWS	SCT	ISOL	ISOL	ISOL	SCT	SCT		
35	KERALA & MAHE	WS	WS	FWS	SCT	SCT	SCT	SCT		
36	LAKSHADWEEP	SCT								

• As the lead period increases forecast accuracy decreases.









- Action may be taken based on ORANGE AND RED COLOUR warnings.
- Vulnerable regions likely urban and hilly areas action may be initiated for heavy rainfall warning.
- As the lead period increases forecast accuracy decreases.

Detailed district wise Multi Hazard weather warning for next five days available at https://mausam.imd.gov.in/responsive/districtWiseWarningGIS.php

Weather forecast over Delhi/NCR during 05th to 08th Apr. 2025

Past Weather:

There has been rise in minimum temperature upto 01°C and fall in maximum temperature upto 01°C over Delhi/NCR during the past 24 hours. The maximum and minimum temperatures over Delhi are in the range of 37 to 39 °C and 18 to 20°C respectively. The minimum temperature was near normal and maximum temperature was above normal upto 04°C at most places. Mainly clear sky conditions with predominant surface wind from the northwest direction with wind speeds less than 16 to 18 kmph prevailed during the past 24 hours. Mainly clear sky conditions with wind speed less than 16 kmph from the west-northwest direction prevailed over the region in the forenoon today.

Weather Forecast:

05.04.2025: Mainly clear sky. Surface winds (speed 10-20 kmph) occasionally gusting to 30 kmph during the day time. The maximum temperature over Delhi is likely to be in the range of 35 to 37°C. The predominant surface wind will likely be from the northwest direction with a wind speed of less than 20 kmph till evening. It would decrease becoming less than 10 kmph from the northwest direction during the night.

06.04.2025: Mainly clear sky. The maximum and minimum temperatures over Delhi are likely to be in the range of 38 to 40°C and 19 to 21°C respectively. The predominant surface wind will likely be from the northwest direction with a wind speed of 04-06 kmph during morning hours. The wind speed will gradually increase thereafter becoming 08-10 kmph from the southwest direction during the afternoon. It will decrease becoming less than 06 kmph from the southeast direction during evening and night.

07.04.2025: Mainly clear sky. Heat wave conditions very likely at most places over Delhi. The maximum and minimum temperatures over Delhi are likely to be in the range of 40 to 42°C and 20 to 22°C respectively. The predominant surface wind will likely be from the southeast direction with a wind speed of 08-10 kmph during morning hours. The wind speed will gradually decrease becoming 04-06 kmph from the southeast direction in the afternoon. It will increase becoming less than 10 kmph from the southeast direction during evening and night.

08.04.2025: Mainly clear sky. Heat wave conditions very likely at most places over Delhi. The maximum and minimum temperatures over Delhi are likely to be in the range of 40 to 42°C and 21 to 23°C respectively. The predominant surface wind will likely be from the southeast direction with a wind speed of 08-10 kmph during morning hours. The wind speed will gradually decrease becoming 04-06 kmph from the east direction in the afternoon. It will increase upto 10 kmph from the southeast direction during evening and night.

❖ Impact expected and action suggested due to

- ✓ Heat Wave to severe heat wave conditions very likely to continue to prevail at isolated/some pockets of Saurashtra & Kutch during 05th-09th; over West Rajasthan during 06th-09th and East Rajasthan on 07th April.
- ✓ Heat wave conditions very likely in isolated pockets of Rajasthan during 05th-10th; West Uttar Pradesh, south Haryana, Delhi, Punjab on 07th-08th; Himachal Pradesh during 05th-07th; Gujarat Region during 06th-09th; West Madhya Pradesh during 07th-10th, East Madhya Pradesh on 08th & 09th and Vidarbha on 09th & 10thApril.

Orange alert Areas

- ➤ High temperature & increased likelihood of heat illness symptoms in people who are either exposed to sun for a prolonged period or doing heavy work.
- ➤ High health concern for vulnerable people e.g. infants, elderly, people with chronic diseases.
- ➤ Avoid heat exposure– keep cool. Avoid dehydration.
- Drink sufficient water- even if not thirsty.
- ➤ Use ORS, homemade drinks like lassi, torani (rice water), lemon water, buttermilk, etc. to keep yourself hydrated.

Yellow alert Areas

- Moderate temperature & heat is tolerable for general public but moderate health concern likely for vulnerable people e.g. infants, elderly, people with chronic diseases.
- Avoid heat exposure.
- Wear lightweight, light colour, loose, cotton clothes.
- Cover your head, use a cloth, hat or umbrella.

Impact expected and action suggested due to isolated thunderstorm with lightning/gusty winds & Hailstorm over Assam & Meghalaya on 05th & 06th and Jammu-Kashmir-Ladakh-Gilgit-Baltistan-Muzaffarabad on 09th April, 2025.

Impact expected:

- Strong wind/hail may damage plantation, horticulture and standing crops.
- ➤ Hail may injure people and cattle at open places.
- Partial damage to vulnerable structures due to strong winds.
- Minor damage to kutcha houses/walls and huts.
- Loose objects may fly.

Action suggested:

- Stay indoors, close windows & doors and avoid travel if possible.
- Take safe shelters; do not take shelter under trees.
- > Do not lie on concrete floors and do not lean against concrete walls.
- Unplug electrical/ electronic appliances.
- Immediately get out of water bodies.
- Keep away from all the objects that conduct electricity.

Agromet advisories for likely impact of Hailstorm / Heavy Rainfall / Gusty Winds / Heatwave

- ➤ In Tamilnadu, Kerala, South Interior Karnataka and Arunachal Pradesh drain out excess water from standing crop and vegetable fields.
- ➤ In Andaman & Nicobar Islands and Assam & Meghalaya, immediately harvest the matured crops, fruits and vegetables and shift the harvested produce in safer places or cover the produce with tarpaulin sheets in the fields. Also make provision to drain out excess water from standing crop and vegetable fields.
- ➤ In **Assam** and **Meghalaya**, use hail net and hail caps to prevent mechanical damage in orchards due to hailstorms.
- ➤ In Punjab, Haryana, West Uttar Pradesh, Rajasthan, Himachal Pradesh, Gujarat State and Madhya Pradesh, apply light and frequent irrigation to standing crops in the evening to protect them from heat waves.
- > Provide mechanical support to horticultural crops and staking to vegetables to avoid lodging.

Livestock / Poultry / Fishery

- ➤ Keep the animals inside the shed during heavy rainfall/hailstorm and provide them balanced feed.
- > Store feed and fodder in a safe place to prevent spoilage.
- > To reduce the effect of heat wave/high temperature, cover the roof of poultry sheds with grass. Also provide clean, hygienic and plenty of drinking water to animals.
- > Construct an outlet with proper netting around the ponds to drain out excess water, thereby preventing fish from escaping in case of overflow.

Legends & abbreviations:

- **♦ Heavy Rain:**64.5-115.5mm; **Very Heavy Rain:**115.6-204.4mm; **Extremely Heavy Rain:** >204.4mm.
- ❖ Obsy: Observatory; AWS: Automatic Weather Station; ARG: Automatic Rain Gauge; dist: District: NH: National Highway; KVK: Krishi Vigyan Kendra; DVC: Damodar Valley Corporation; PTO: Part Time Office, Aero: Aerodrome, IAF: Indian Air Force.
- **Region** wise classification of meteorological Sub-Divisions:
 - Northwest India: Western Himalayan Region (Jammu-Kashmir-Ladakh-Gilgit-Baltistan-Muzaffarabad, Himachal Pradesh and Uttarakhand); Punjab, Haryana-Chandigarh-Delhi; West Uttar Pradesh, East Uttar Pradesh, West Rajasthan and East Rajasthan.
 - Central India: West Madhya Pradesh, East Madhya Pradesh, Vidarbha and Chhattisgarh.
 - East India: Bihar, Jharkhand, Sub-Himalayan West Bengal & Sikkim; Gangetic West Bengal, Odisha and Andaman & Nicobar Islands.
 - Northeast India: Arunachal Pradesh, Assam & Meghalaya and Nagaland, Manipur, Mizoram & Tripura.
 - West India: Gujarat Region, Saurashtra & Kutch, Konkan & Goa, Madhya Maharashtra and Marathawada.
 - South India: Coastal Andhra Pradesh & Yanam, Telangana, Rayalaseema, Coastal Karnataka, North Interior Karnataka, South Interior Karnataka, Kerala & Mahe, Tamil Nadu, Puducherry & Karaikal and Lakshadweep.



राष्ट्रीय मौसम पूर्वानुमान केन्द्र भारत मौसम विज्ञान विभाग पृथ्वी विज्ञान मंत्रालय

National Weather Forecasting Centre India Meteorological Department **Ministry of Earth Sciences**

LEGENDS

16



4. नागालैंड, मणिपुर, मिजोरम और त्रिपुरा 5. उप-हिमालयी पश्चिम बंगाल और सिक्किम

6. गंगीय पश्चिम बंगाल



8. झारखंड

9. बिहार

10. पूर्वी उत्तर प्रदेश

11. पश्चिम उत्तर प्रदेश

12. उत्तराखंड

13. हरियाणा, चंडीगढ़ और दिल्ली

14. पंजाब

15. हिमाचल प्रदेश

16. जम्मू और कश्मीर और लद्दाख

17. पश्चिम राजस्थान

18. पूर्वी राजस्थान

19. पश्चिम मध्य प्रदेश

20. पूर्वी मध्य प्रदेश

21. गुजरात

22. सौराष्ट्र

23. कोंकण और गोवा

24. मध्य महाराष्ट्र

25. मराठवाड़ा

26. विदर्भ

27. छत्तीसगढ़

28. तटीय आंध्र प्रदेश और यनम

29. तेलंगाना

30. रायलसीमा

31. तमिलनाडु, पुडुचेरी और कराईकल

32. तटीय कर्नाटक

33. आतंरिक उत्तरी कर्नाटक

Sust Raising Winds

34. आतंरिक दक्षिणी कर्नाटक

35. केरल और माहे

36. लक्षद्वीप



2. Arunachal Pradesh

3. Assam & Meghalaya

4. Nagaland, Manipur, Mizoram & Tripura

5. Sub-Himalayan West Bengal & Sikkim

6. Gangetic West Bengal

7. Odisha

8. Jharkhand

9. Bihar

10. East Uttar Pradesh

11. West Uttar Pradesh

12. Uttarakhand

13. Haryana, Chandigarh & Delhi

14. Puniab

15. Himachal Pradesh

16. Jammu & Kashmir and Ladakh

17. West Rajasthan

18. East Rajasthan

19. West Madhya Pradesh

20. East Madhya Pradesh

21. Gujarat

22. Saurashtra

23. Konkan & Goa

24. Madhya Maharashtra

25. Marathwada

26. Vidarbha

27. Chhattisgarh

28. Coastal Andhra Pradesh & Yanam

29. Telangana

30. Rayalaseema

31. Tamilnadu, Puducherry & Karaikal

50 - 75

> 75

32. Coastal Karnataka

33. North Interior Karnataka

34. South Interior Karnataka

35. Kerala & Mahe

36. Lakshadweep

Very Likely

Most Likely

SPATIAL DISTRIBUTION (% of Stations reporting)

% Stations	Category	% Stations	Category
76-100	Widespread (WS/Most Places)	26-50	Scattered (SCT/A Few Places)
51-75	Fairly Widespread (FWS/Many Places)	1-25	Isolated (ISOL)



Strong Surface Winds





DEFINITION/CRITERIA Heavy: 64.5 to 115.5 mm/cm * Very Heavy: 115.6 to 204.4 mm/cm Rain/ Snow * Extremely Heavy: > 204.4 mm/cm When maximum temperature of a station reaches ≥40° C for plains and ≥30° C for hilly regions (a) Based on Departure from normal Heat Wave: Maximum Temperature Departure from normal 4.5° C to 6.4° C. Severe Heat Wave: Maximum Temperature Departure from normal ≥6.5° C (b). Based on Actual maximum temperature **Heat Wave** Heat Wave: When actual maximum temperature ≥45°C Severe Heat Wave: When actual maximum temperature ≥47°C (c). Criteria for heat wave for coastal stations When maximum temperature departure is >4.5°C from normal. Heat Wave may be described provided maximum temperature ≥37°C When maximum temperature remains 40°C Warm Night: When minimum temperature departure 4.5 °C to 6.4 °C. **Warm Night** Severe Warm Night: When minimum temperature departure >6.4 °C. When minimum temperature of a station ≤10°C for plains and ≤0°C for hilly regions. (a). Based on departure Cold Wave: Minimum Temperature Departure from normal -4.5 °C to -6.4 °C Severe Cold Wave: Minimum Temperature Departure from normal \leq -6.5 °C **Cold Wave** (b) Based on actual Minimum Temperature (for Plains only) Cold Wave : When Minimum Temperature is ≤ 4.0 °C Severe Cold Wave: When Minimum Temperature is ≤ 2.0 °C (c) For Coastal Stations When Minimum Temperature departure is ≤-4.5 °C & actual Minimum Temperature is ≤ 15 °C When minimum temperature of a station ≤10°C for plains and ≤0°C for hilly regions Based on departure **Cold Day** Cold Day: Maximum Temperature Departure from normal -4.5 °C to -6.4 °C. Severe Cold Day: Maximum Temperature Departure from normal ≤ -6.5 °C Phenomenon of small droplets suspended in air and the horizontal visibility < 1km Moderate Fog: When the visibility between 500-200 metres Dense Fog: when the visibility between 50- 200 metres Fog Very Dense Fog: when the visibility < 50 metres Sudden electrical discharges manifested by a flash of light (Lightning) and a sharp rumbling sound (thunder) Thunderstorm **Dust/Sand** An ensemble of particles of dust or sand energetically lifted to great heights by a strong and turbulent wind. Ice deposits on ground Frost Air temperature ≤4°C (over Plains) A strong wind that rises suddenly, lasts for atleast 1 minute. Moderate: Wind speed 52-61 kmph Squall Severe: Wind speed 62-87 kmph Very Severe: Wind speed >87 kmph Effect of various waves in the sea over specific area Rough to very rough: Wind speed 41-62 kmph (22-33 knots) & Wave height 2.5-6 metre Sea State High to very high: Wind speed 63-117 kmph (34-63 knots) & Wave height 6-14 metre Phenomenal: Wind speed >117 kmph (>63 knots) & Wave height >14 metre Cyclonic Storm: Wind speed 62-87 kmph (34-47 knots) Severe Cyclonic Storm: Wind speed 88-117 kmph (48-63 knots) Very Severe Cyclonic Storm: Wind speed 118-165 kmph (64 - 89 knots) Extremely Severe Cyclonic Storm: Wind speed 166-220 kmph (90 -119 knots) Cyclone Super Cyclone Strom: Wind speed >220 kmph (>119 knots)

* Red colour warning does not mean "Red Alert", Red colour warning means "Take Action". Forecast and Warning for any day is valid from 0830 hours IST of day till 0830 hours IST of next day. For more details, kindly visit https://mausam.imd.gov.in or contact: 011-2434-4599 (Service to the Nation since 1875)

Hot and Humid: When maximum temperatures remain 3°C above normal along with the above normal relative humidity.